

DK Helicopter Landing Guidelines

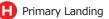


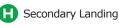
Coordinates: 51°40′01″N 000°31′13″W

Elevation: 427 FT AMSL What 3 Words: ///opens.boss.rides DK Engineering ICAO Code: **T572**

<u>PPR Required</u> - Please contact Harvey Stanley +44 (0)7876 899812 JET A1 & AVGAS 100LL fuel available from Denham Aerodrome (5 miles South - 51°35′18″N 000°30′47″W) Contact Denham HQ Aviation Ops: +44 (0)1895 833373 • Denham Radio: 130.730

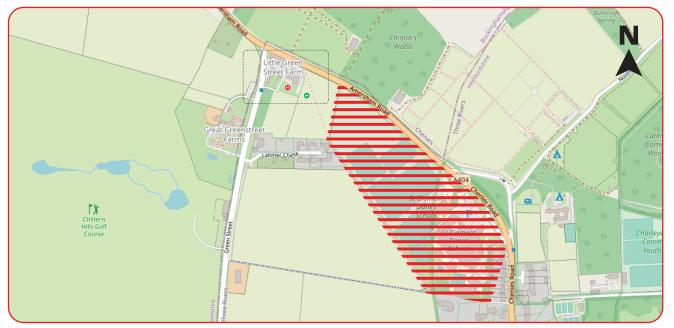






Please be aware of the public footpath adjacent to the secondary landing position.

Notice: Please be advised of the School and playing fields located due East, we would be grateful if helicopter pilots could avoid overflight of this area particularly on weekdays. (Marked red hatchings below).



International Arrivals: DK's pad is able to accept international arrivals, Pilots arriving from oversees must submit a GAR Flight plan and provide a copy to DK. Firearms must be Declared. Pets / Animals not allowed.

DK Engineering Helipad ICAO Code: T572



Acquisition Consultancy | Sales | Service | Restoration to Perfection | Engine Building | Race Preparation | Rolling Road | Storage